Perspectives on the Comprehensive Everglades Restoration Plan Implementation Process

Cindy Thomas
Native American Program Manager
Jacksonville District

April 17, 2024

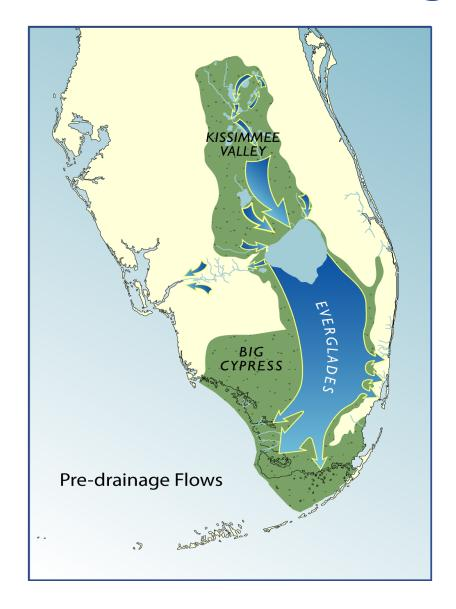






The Historic Everglades Ecosystem

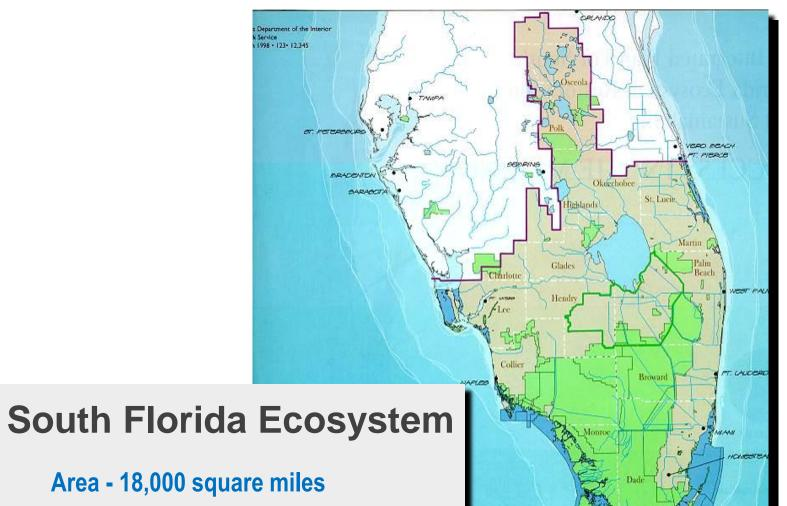




- Natural system composed of over 9 million acres of lakes, rivers and wetlands
- Water flowed from central Florida through Lake Okeechobee and south into Florida Bay
- Unique and diverse mosaic of habitat
- Over 60 inches of rain annually
- Very flat slopes one inch per mile







Area - 18,000 square miles

Twice the size of New Jersey

Population today - ~7 million





Pre-development "River of Grass"




Swamp/Muck Lands "Reclaimed" for Agriculture



Settlement Continues



Catastrophic Hurricanes





C&SF Authorized



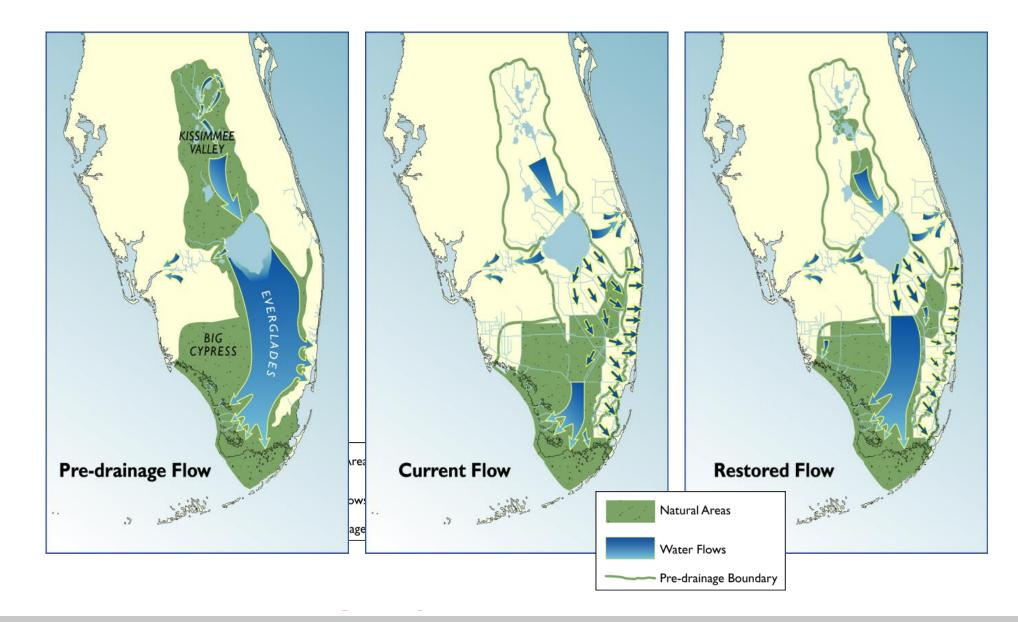
Extensive Floods

Changes



💢 Central Everglades Restoration Plan Goal 🖼







Planning Study Participation Opportunities 🔤



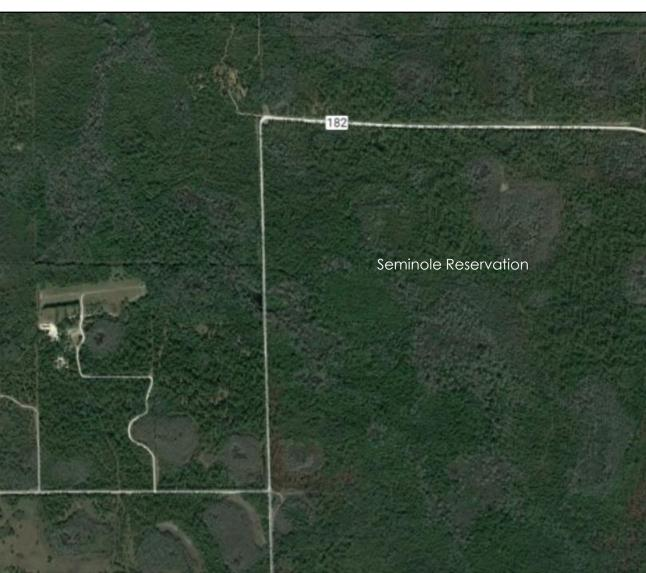
- RECOVER Meetings
 - Module Development
 - Weekly meetings
- Working Group and Science Coordination Group Membership and Meetings
- Task Force Meetings and Membership
- Project Sub-team Meetings
 - Eco-sub-team
 - Water Quality sub-team
 - Cultural Resource sub-team
 - Plan Formulation sub-team



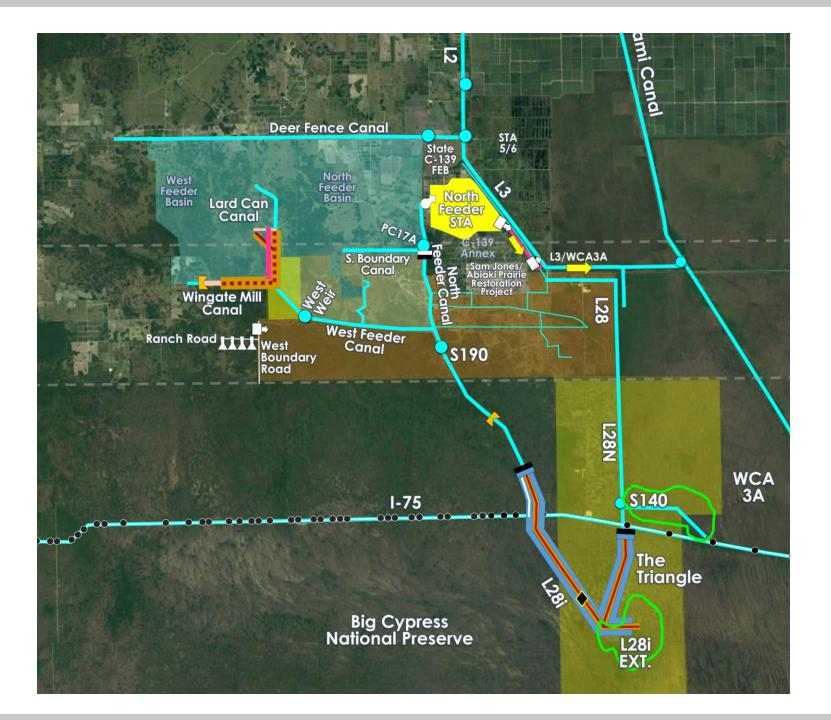














WERP RECOMNDED PLAN









WERP RECOMNDED PLAN





REstoration, COordination, VERification



















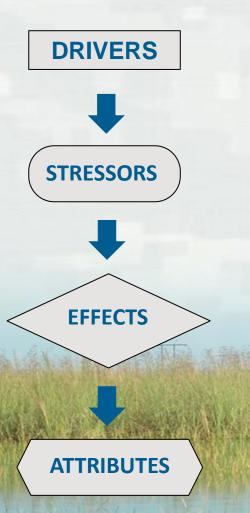


Applied Science Strategy




Conceptual Ecological Monitoring and Models Assessment Plan

Adaptive Management



CERP MONITORING AND ASSESSMENT PLAN **Restoration Coordination and VERification** (RECOVER) the journey to restore America's Everglades Comprehensive Everglades Restoration Plan Central and Southern Florida Project Revised December 2009





Applied Science Strategy



Conceptual Ecological Models

DRIVERS



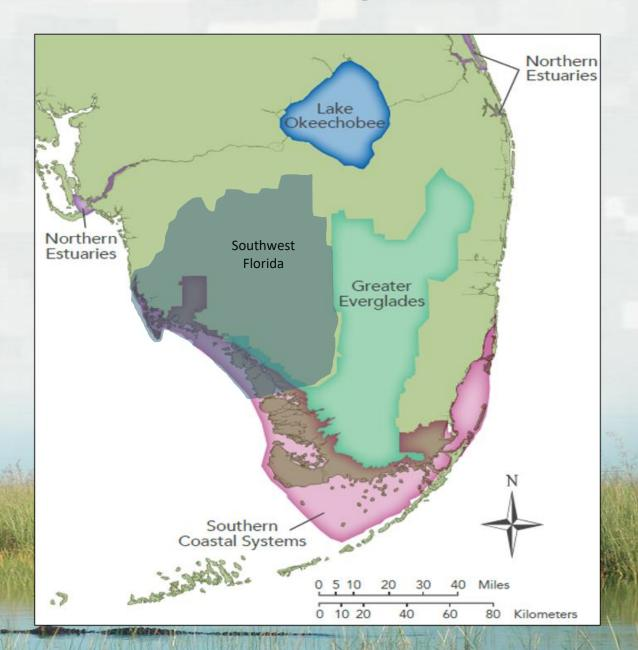
STRESSORS



EFFECTS



ATTRIBUTES



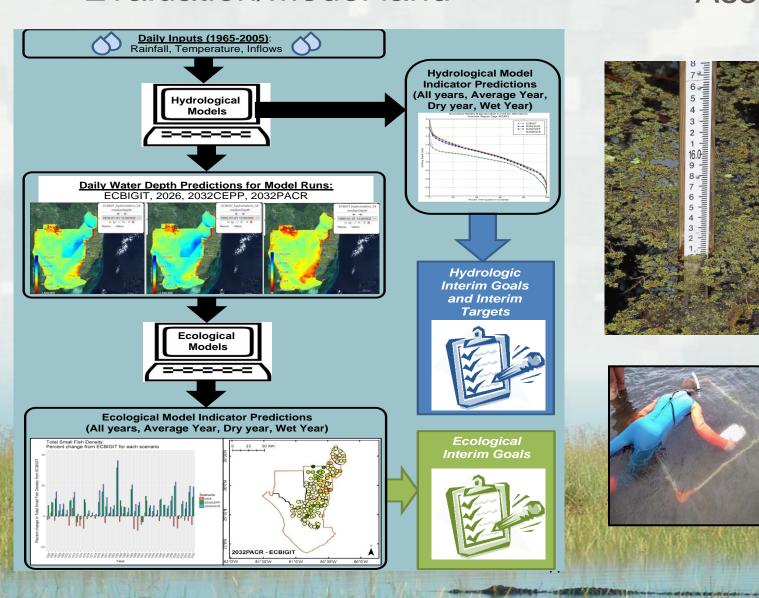


Performance Measures




Evaluation/Model land

Assessment/Reality

















Incorporation of Indigenous Knowledge



Miccosukee Tribe of Indians

Business Council Members Talbert Cypress, Chairman

Lucas K. Osceola, Assistant Chairman Kenneth H. Cypress, Treasurer William J. Osceola, Secretary Pete Osceola, Jr., Lawmaker

January 25th, 2024

Martha Williams Director U.S. Fish and Wildlife Service 1849 C St., NW Washington, DC 20240

Colonel James L. Booth United States Army Corps of Engineers Jacksonville District 701 San Marco Boulevard Jacksonville, FL 32207

Drew Bartlett Executive Director South Florida Water Management District 3301 Gun Club Road West Palm Beach, FL 33406

SUBJECT: Statement of Indigenous Traditional Ecological Knowledge Regarding Historic Miccosukee Water Conservation Area 3-A Conditions

The Miccosukee Tribe of Indians of Florida is a federally-recognized sovereign Native American Tribe, based in the Central and Western Everglades. The Everglades, and the Miccosukee people that live within it, have suffered from water mismanagement. In our last statement of Indigenous Traditional Ecological Knowledge (sent March 24th, 2023) prepared in collaboration with our Everglades Advisory Committee, we highlighted the impacts of seasonal closures of the S-12 A & B flow gates, specifically as it relates to the negative impacts of water depth, the negative impacts of impeded water flow, the specific impacts of engineered floods on tree islands and wading birds, and the need for holistic – rather than single-species – ecosystem management in the Everglades. This statement follows our prior statement, building on further interviews with our Everglades Advisory Committee, and focuses on historic water depths and

RECOVER & Miccosukee Tribe of Indians of Florida (MTIF) Field Visit Field Visit Summary November 18th 2022

WebEx Meeting Location https://usace1.webex.com/meet/rodrigo.sedeno

-Join by Phone-

USA Toll-Free: 1-844-800-2712

Attendees: Craig van der Heiden (MTIF), Gina Ralph (USACE), Jenna May (USACE), Marcel Bozas (MTIF), Phyllis Klarmann (SFWMD), Rodrigo Sedeno (USACE)

Site Visit Purpose:

-A general tour of the Miccosukee Reservation

-Discuss Everglades Restoration and learn from each other's perspectives.

Objectives:

- Learn and understand the challenges facing the MTIF Natural Resource Program
- Discuss various components of Indigenous Traditional Ecological Knowledge (ITEK)
- Provide MTIF information on RECOVER mission and processes.
- Identify paths for future collaboration.

Field Visit Summary:

1. Introduction

(MTIF: -Craig van der Heiden (Natural Resources Director) -Marcel Bozas (Wildlife Biologist)			
	RECOVER: -Gina Ralph (USACE) -Jenna May (USACE) -Phyllis Klarmann (SFWMI -Rodrigo Sedeno (USACE)	D)		
	0			





Incorporation of Indigenous Knowledge







Incorporation of Indigenous Knowledge

Development of Tree Island Performance Measure





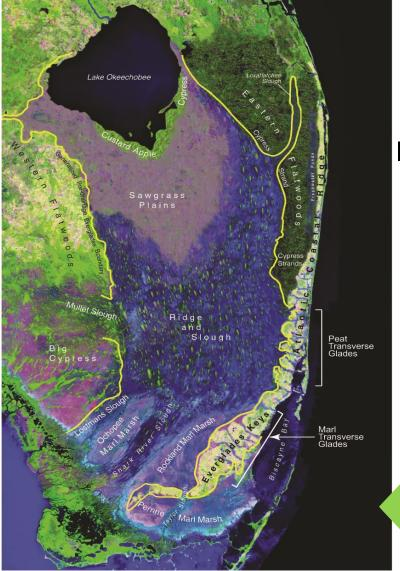












Is it possible to go from this...

back to this?







Questions?











